

Data processing and visualization at SOCIB

C. Troupin, J. P. Beltran, B. Frontera, S. Gómara, M. Gomila, A. Krietemeyer, C. Muñoz, M. À. Rújula, I. Serra, J. Tintoré





Make available as much good data as possible

to the maximum number of users



✗ Data acquisition

♥ Processing

(including Quality Control **☑**)

C Processing

✗ Data acquisition

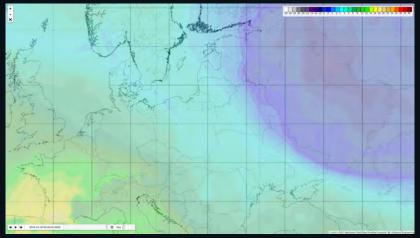
(including Quality Control **☑**) □ Distribution & □ visualisation





WMS

NOAA nowCOAST weather radar



WMS

Temperature from IBL Software Engineering



GPX or KML

GPS tracks comparison



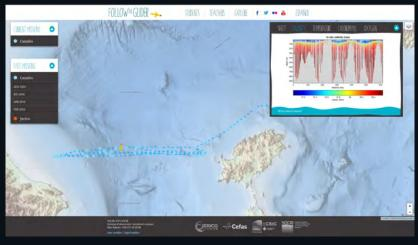
GeoJSON

Oil spill model

Possible topic for ODIP toward standardisation of date format in GeoJSON files

https://github.com/socib/Leaflet.TimeDimension

Follow-the-Glider

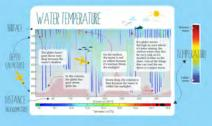


http://followtheglider.socib.es

Follow-the-Glider

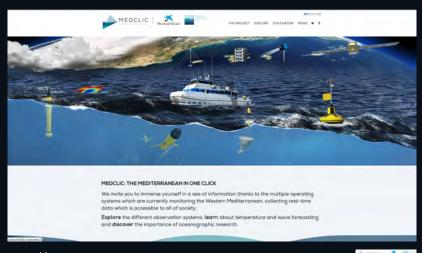
HOW DO WE READ THE DATA WE RECEIVE FROM A GUDER?

the nor the face we recent have a piller to put agester start. They were hard to read, but it is extend to make this put think.
This is a district showing the way temperature with quainst down the glider's counts over assert likewoods; have colours as deeper
than others. Their because the glider down of obsery rate the term begin, the lates which these the piller are to love in the face of the piller contribution of the glider contribution of the glider contribution of the glider contributions.

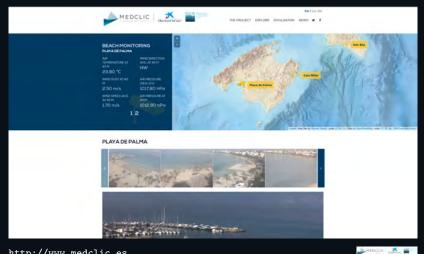


http://followtheglider.socib.es

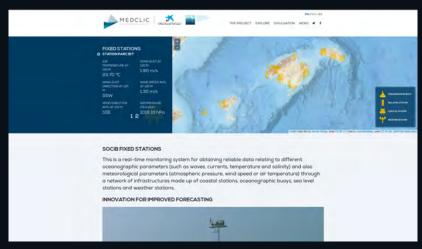
Medclic: scientific and outreach project



Medclic: scientific and outreach project



Medclic: scientific and outreach project



Apps for smartphones



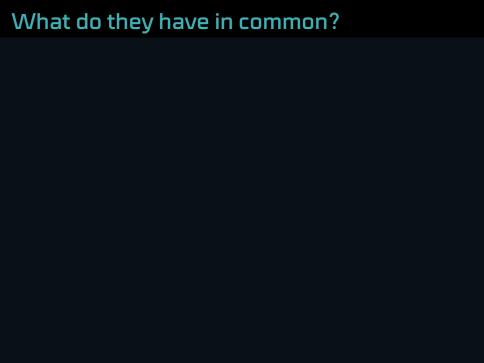
- † https://play.google.com/store/apps/details?id=com.socib thttps://itunes.apple.com/us/app/socib/id482542716?mt=8

Apps for smartphones



Augmented reality

- Points of interest
- Nearby observing platforms
- Reporting observations
- -- Access to real-time data



Data Discovery

RESTful web services to provide information and data of SOCIB platforms

Data Discovery

- Give me the list of active fixed stations
- Tell me the last measurements from a given station
- List the stations providing sea level measurements
- **--•** ...

Data Discovery 🔍

"It was quite easy you did a very good job and your services were really easy to integrate!"

Data Discovery 🔍

"It was quite easy you did a very good job and your services were really easy to integrate!"

"We had to create a specific database only to manage your data because of the way you organise them internally."

New data API

Easier data access for any type of users general public, delovepers, data managers, scientists, ...

New data API

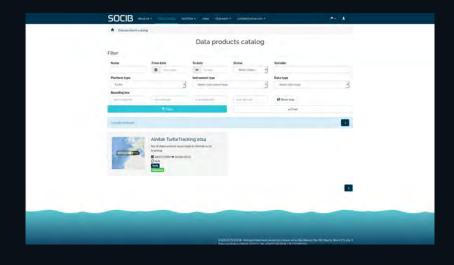
- Easier data access for any type of users general public, delovepers, data managers, scientists, ...
- Easier developments of external applications visualisation, apps, data analysis ...

New data API

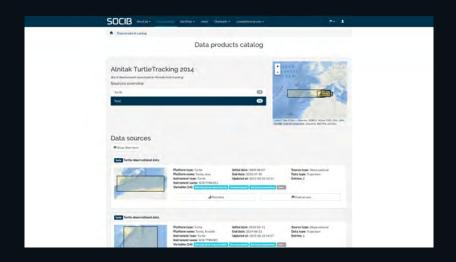
- Easier data access for any type of users general public, delovepers, data managers, scientists, ...
- Easier developments of external applications visualisation, apps, data analysis ...
- 3 Data provided in different formats

 NetCDF, CSV, JSON, ...

New data API and new data catalog



New data API and new data catalog



New data API and new data catalog



C Processing

✗ Data acquisition

(including Quality Control **☑**) □ Distribution & □ visualisation

©: Processing (including Quality Control ☑)

SOCIB data processing



SOCIB data processing



Multi-platform observing system



Multi-platform observing system



Data processing at SOCIB















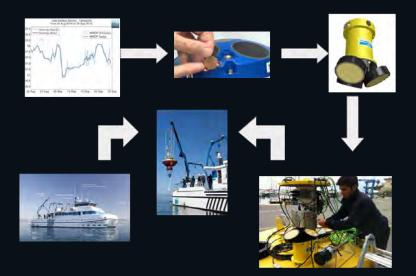


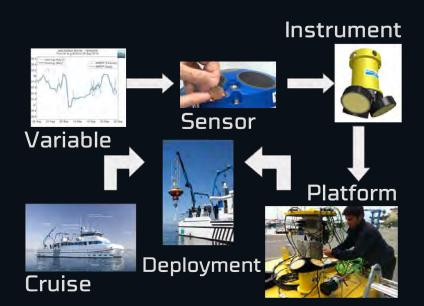




Emulating reality

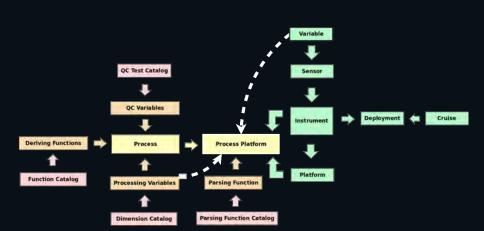


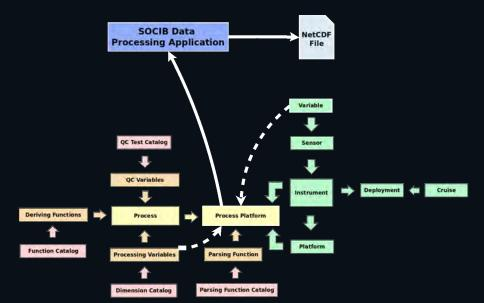




Developing creativity







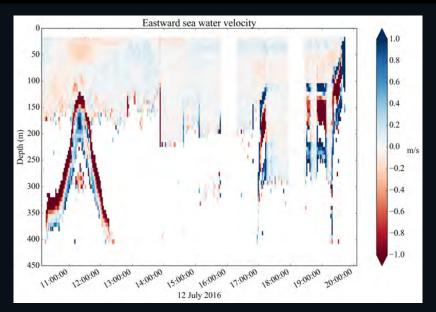
In a few words ...

Robustness Versatility Quickness In a few words ...

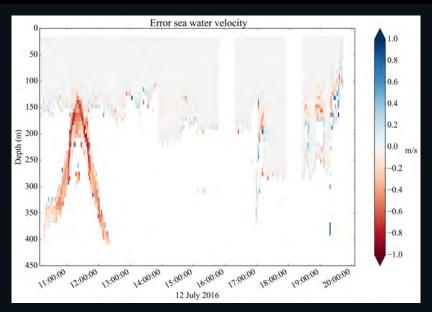
Robustness Versatility Quickness

Need a proof?

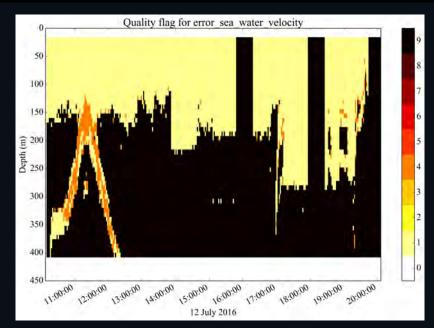
R/V ADCP data processing

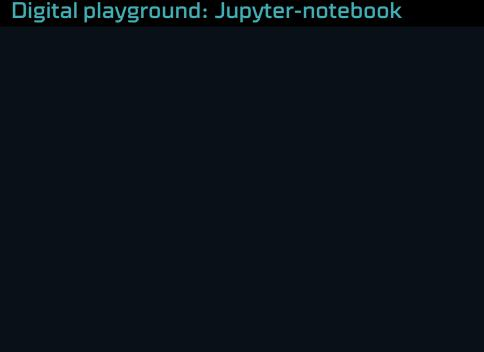


R/V ADCP data processing



R/V ADCP data processing





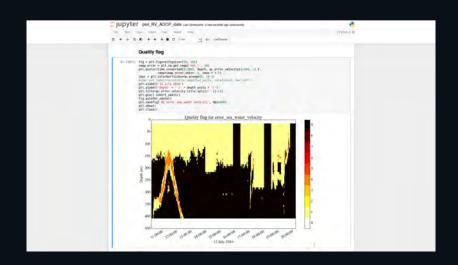
Digital playground: Jupyter-notebook

Text Code fragment Figures, animations or interactive maps


markdown python, Julia, R, ...

Data story telling

Digital playground: Jupyter-notebook

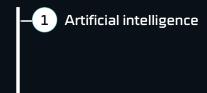


Digital playground: Jupyter-notebook



Folium package in python to interact with Leaflet

Future work



Infer relevant information during the data processing in order to improve for example, the quality control

Future work



Combining internal and external data (smartphone sensors, Automatic Identification System (AIS) data, ...)

Future work

- 1 Artificial intelligence
- -- 2 Big Data
- —(3) Citizen science

Collecting geo-localised photos shared through social media and link them to specific marine events

Conclusions



Conclusions



Thanks for your attention

Tools https://github.com/socib/Leaflet.TimeDimension https://jupyter.org/

Web http://medclic.es/ http://followtheglider.socib.es/

Apps http://apps.socib.es/

https://play.google.com/store/apps/details?id=com.socib https://itunes.apple.com/us/app/socib/id482542716?mt=8